

Environmental Impact Assessment Report

Appendix 17.2

Volume 3 Part 9







APPENDIX 17.2

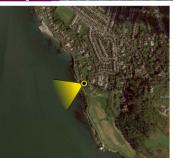
PHOTOMONTAGES

Dublin Port 3FM

Project: NI 2545 June 2024









Viewpoint Map Tripod Location

Camera	Nikon D600	Easting	726577	Title
Date	02.04.23 - 08.40	Northing	737522	
View height	1.65 m AGL	Direction	240°	
Field of View	65*	Distance	6620 m	

VP01 Strand Road, Howth Existing View

Data Details	Drawn by:	PM	Proje
Projection: IRENET	Checked:	RH	
Data Source: RPS 2023	Job Ref:	NI 2545	
Statue: Einal	Date:	June 2024	











Viewpoint Map

Camera	Nikon D600	Easting	726577	Title
Date	02.04.23 - 08.40	Northing	737522	
View height	1.65 m AGL	Direction	240°	

6620 m

Field of View 65°

VP01 Strand Road, Howth Red Line Extents

Data Details		Drawn by:	PM	Project:
Projection: IRENET		Checked:	RH	
Data Source:	RPS 2023	Job Ref:	NI 2545	
Facetories .	Plant	Done	Sec. 2024	











Viewpoint Map Tripod Location

Camera	Nikon D600	Easting	726577	Title
Date	02.04.23 - 08.40	Northing	737522	
View height	1.65 m AGL	Direction	240°	
Field of View	65*	Distance	6620 m	

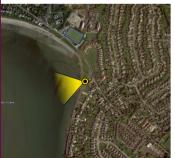
ь:	
	VP01 Strand Road, Howth
	Proposed View

Data Details	Drawn by:	PM	Project:
Projection: IRENET	Checked:	RH	
Data Source: RPS 2023	Job Ref:	NI 2545	
Status: Eigal	Date	Juno 2024	











Viewpoint Map

Camera	Nikon D600	Easting	726316	Title
Date	02.04.23 08:50	Northing	738752	
View height	1.65 m AGL	Direction	230°	
Field of View	65*	Distance	7200 m	

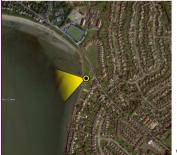
VP02 Sutton Strans
Existing View

Data Details	Drawn by:	PM	Projec
Projection: IRENET	Checked:	RH	
Data Source: RPS 2023	Job Ref:	NI 2545	
Status Final	Date	June 2024	











Viewpoint Map

Camera	Nikon D600	Easting	726316	Title
Date	02.04.23 08:50	Northing	738752	
View height	1.65 m AGL	Direction	230°	
Field of View	65*	Distance	7200 m	

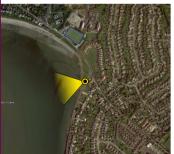
VP02 Sutton Strand Red Line Extents

Data Details		Drawn by:	PM	Project
Projection: IRENET		Checked:	RH	
Data Source: RPS 2	2023	Job Ref:	NI 2545	
Status Final		Date	June 2024	











Viewpoint Map

Camera	Nikon D600	Easting	726316	Title
Date	02.04.23 08:50	Northing	738752	
View height	1.65 m AGL	Direction	230°	
Field of View	65*	Distance	7200 m	

VP02 Sutton Strand Proposed View

Data Details	Drawn by:	PM	Projec
Projection: IRENET	Checked:	RH	
Data Source: RPS 2023	Job Ref:	NI 2545	
Status Final	Date	June 2024	1











Camera	Nikon D600	Easting	723262	Title:
Date	02.04.23 09:15	Northing	736719	
View height	1.65 m AGL	Direction	225*	
Field of Mour	65*	Distance	25 90 m	7

VP03 Bull Island
Existing View

Data Details	Drawn by:	PM	Projec
Projection: IRENET	Checked:	RH	
Data Source: RPS 2023	Job Ref:	NI 2545	
Status: Final	Date:	June 2024	











Tripod Location

Camera	Nikon D600	Easting	723262	Title
Date	02.04.23 09:15	Northing	736719	
View height	1.65 m AGL	Direction	225*	1
Field of Mour	65*	Distance	25 90 m	7


VP03 Bull Island Red Line Extents

Data Details	Drawn by:	PM	Proj
Projection: IRENET	Checked:	RH	
Data Source: RPS 2023	Job Ref:	NI 2545	
Status: Final	Date:	June 2024	











Viewpoint Map Tripod Location

Camera	Nikon D600	Easting	723262	Title:
Date	02.04.23 09:15	Northing	736719	
View height	1.65 m AGL	Direction	225°	
Field of View	65*	Distance	3580 m	

VP03 Bull	Island
Proposed	View

Data Details	Drawn by:	PM	Projec
Projection: IRENET	Checked:	RH	
Data Source: RPS 2023	Job Ref:	NI 2545	
Status: Final	Date:	June 2024	











Tripod Location


Camera	Nikon D600	Easting	721617	Title:
Date	02.04.23 09:40	Northing	735553	
View height	1.65 m AGL	Direction	230°	
Field of View	65°	Distance	1185 m	1

VI	P04	Bull	Wall
Е	xisti	ing \	∕iew

Data Details		Drawn by:	PM	Projec
	Projection: IRENET	Checked:	RH	
	Data Source: RPS 2023	Job Ref:	NI 2545	
	Status Final	Date	June 2024	7











Tripod Location

Camera	Nikon D600	Easting	721617	Title:
Date	02.04.23 09:40	Northing	735553	1
View height	1.65 m AGL	Direction	230°	1
Field of View	65*	Distance	1185 m	7

VP04 Bull Wall Red Line Extents

Data Details	Drawn by:	PM	Project
Projection: IRENET	Checked:	RH	
Data Source: RPS 2023	Job Ref:	NI 2545	
Status: Final	Date:	June 2024	







Viewpoint Map



Tripod Location

Camera	Nikon D600	Easting	721617	Title:
Date	02.04.23 09:40	Northing	735553	
View height	1.65 m AGL	Direction	230°	
Field of Mour	cc+	Dictoreo	1105 m	7

VP04 Bull Wall
Proposed View

Data Details	Drawn by:	PM	Project:
Projection: IRENET	Checked:	RH	
Data Source: RPS 2023	Job Ref:	NI 2545	
Status: Final	Date:	June 2024	











Camera	Nikon D600	Easting	720384	Title
Date	02.04.23 09:55	Northing	735692	1
View height	1.65 m AGL	Direction	180°	1
Field of View	65*	Distance	800 m	1

VP05 Clontarf Slipway
Existing View

Data Details	Drawn by:	PM	Project
Projection: IRENET	Checked:	RH	
Data Source: RPS 2023	Job Ref:	NI 2545	
Status: Final	Date:	June 2024	

Tripod Location











Viewpoint Map

Camera	Nikon D600	Easting	720384	Title
Date	02.04.23 09:55	Northing	735692	1
View height	1.65 m AGL	Direction	180°]
Field of View	65*	Distance	800 m	1

VP05 Clontarf Slipway Red Line Extents

Data Details	Drawn by:	PM	Project:
Projection: IRENET	Checked:	RH	
Data Source: RPS 2023	Job Ref:	NI 2545	
Status Final	Date	Juno 2024	











Viewpoint Map

Camera	Nikon D600	Easting	720384	Title
Date	02.04.23 09:55	Northing	735692	
View height	1.65 m AGL	Direction	180°	
mark to the state of	crt	Distance	000	1

VP05 Clontarf Slipway
Proposed View

Data Details		Drawn by:	PM	Project:
	Projection: IRENET	Checked:	RH	
	Data Source: RPS 2023	Job Ref:	NI 2545	
	Status Final	Date	June 2024	1











Viewpoint Map

Camera	Nikon D600	Easting	718349	Title:
Date	02.04.23 10:10	Northing	736112	
View height	1.65 m AGL	Direction	140°	
			_	

VP06 Alfie Byrne Road Existing View

Data Details	Drawn by:	PM	Project
Projection: IRENET	Checked:	RH	
Data Source: RPS 2023	Job Ref:	NI 2545	
Final Control	Doto	June 2024	1

Dublin Port 3FM

Tripod Location











Tripod Location Viewpoint Map

Camera	Nikon D600	Easting	718349	Title:
Date	02.04.23 10:10	Northing	736112	
View height	1.65 m AGL	Direction	140°	
Field of View	65°	Distance	1170 m	1

VP06 Alfie Byrne Road
Red Line Extents

Data Details		Drawn by:	PM	Proj
	Projection: IRENET	Checked:	RH	
	Data Source: RPS 2023	Job Ref:	NI 2545	
	Status: Final	Date:	June 2024	











Tripod Location

Camera	Nikon D600	Easting	718349	Title:
Date	02.04.23 10:10	Northing	736112	
View height	1.65 m AGL	Direction	140°	
Field of View	65*	Distance	1170 m	

VP06 Alfie Byrne Road
Proposed View

Data Details	Data Details Drawn by:		Proje
Projection: IRENET	Checked:	RH	
Data Source: RPS 2023	Job Ref:	NI 2545	
Status Final	Date	June 2024	











Viewpoint Map


Camera	Nikon D600	Easting	717113	Titl
Date	20.04.23 15:10	Northing	734452	
View height	1.65 m AGL	Direction	100°	
Field of View	65°	Distance	7935 m	

E.
VP07 Samuel Beckett Bridge
Existing View
o o

Data Details	Drawn by:	PM	Project:
Projection: IRENET	Checked:	RH	
Data Source: RPS 2	023 Job Ref:	NI 2545	
Etatura Einal	Data	Juno 2024	1











Tripod Location

Camera	Nikon D600	Easting	717113	Titl
Date	20.04.23 15:10	Northing	734452	
View height	1.65 m AGL	Direction	100°	
Plate agreem	CER	Distance	2025	7

VP07 Samuel Beckett Bridge
Red Line Extents

Viewpoint Map

Data Details		Drawn by:	PM	Project:
Projection: IR	ENET	Checked:	RH	
Data Source:	RPS 2023	Job Ref:	NI 2545	
Status:	Final	Date:	June 2024	











Tripod Location

Camera	Nikon D600	Easting	717113	Title
Date	20.04.23 15:10	Northing	734452	
View height	1.65 m AGL	Direction	100*	
Photo of the con-	CER	Distance	2025	7

le:	
	VP07 Samuel Beckett Bridge
	Proposed View

Viewpoint Map

Data Details	Drawn by:	PM	Project:
Projection: IRENET	Checked:	RH	
Data Source: RPS 2023	Job Ref:	NI 2545	
Statue Einal	Date:	June 2024	











Tripod Location Viewpoint Map

Camera	Nikon D600	Easting	718465	Title:
Date	02.04.23 12:50	Northing	734075	1
View height	1.65 m AGL	Direction	320°	1
Field of Mour	cc+	Distance	100 m	7

VP08a Pigeon House Road
Existing View

Data Details	Drawn by:	PM	Project
Projection: IRENET	Checked:	RH	
Data Source: RPS 2023	Job Ref:	NI 2545	
Status: Einal	Date	Juno 2024	











Viewpoint Map

Camera	Nikon D600	Easting	718465	Title
Date	02.04.23 12:50	Northing	734075	
View height	1.65 m AGL	Direction	320°	
Field of View	65*	Distance	100 m	

VP08a Pigeon House Road Red Line Extents

Data Details	Drawn by:	PM	Project
Projection: IRENET	Checked:	RH	
Data Source: RPS 2023	Job Ref:	NI 2545	
Statue Einal	Date:	June 2024	











Tripod Location Viewpoint Map

Camera	Nikon D600	Easting	718465	Title:
Date	02.04.23 12:50	Northing	734075	
View height	1.65 m AGL	Direction	320°	
m. 11 Com				7

VP08a Pigeon House Road
Proposed View

Data Details	Drawn by:	PM	Projec
Projection: IRENET	Checked:	RH	
Data Source: RPS 2023	Job Ref:	NI 2545	
Status Final	Date	June 2024	











Viewpoint Map

Camera	Nikon D600	Easting	718465	Title
Date	02.04.23 12:50	Northing	734075	
View height	1.65 m AGL	Direction	80°	
m. 11 fee				1

VP08b Pigeon House Road	
Existing View	

Data Details		Drawn by:	PM	Project
Projection: IR	ENET	Checked:	RH	
Data Source:	RPS 2023	Job Ref:	NI 2545	
Statue	Einal	Date:	June 2024	

Tripod Location











Viewpoint Map Tripod Location

Camera	Nikon D600	Easting	718465	Title:
Date	02.04.23 12:50	Northing	734075	
View height	1.65 m AGL	Direction	80°	
Field of View	65*	Distance	100 m	

,	VP08b Pigeon House Road
	Red Line Extents

Data Details	Drawn by:	PM	Project:
Projection: IRENET	Checked:	RH	
Data Source: RPS 2023	Job Ref:	NI 2545	
Charles Charl	Date	ture 2024	









Easting

Northing

Direction

Distance

100 m

Nikon D600

View height

Field of View

02.04.23 12:50

1.65 m AGL



Viewpoint Map

718465	Title:
734075	VP08b Pigeon House Road
en*	Proposed View

Data Details	Drawn by:	PM	Project:
Projection: IRENET	Checked:	RH	
Data Source: RPS 2023	Job Ref:	NI 2545	
Statue: Einal	Date:	June 2024	











Viewpoint Map

Camera	Nikon D600	Easting	719046	Title:
Date	02.04.23 11:55	Northing	733019	1
View height	1.65 m AGL	Direction	75°	1
Field of Mour	cc+	Dictoreo	960 m	1

VP09 Beach Road
Existing View

Data 0	Details	Drawn by:	PM	Proje
Projection: IR	ENET	Checked:	RH	
Data Source:	RPS 2023	Job Ref:	NI 2545	
Statue	Einal	Date:	June 2024	1











Viewpoint Map

Camera	Nikon D600	Easting	719046	Title:
Date	02.04.23 11:55	Northing	733019	
View height	1.65 m AGL	Direction	75°	1
Field of View	65*	Distance	860 m	1

VP09 Beach Road Red Line Extents

Data 0	Details	Drawn by:	PM	Proje
Projection: IR	ENET	Checked:	RH	
Data Source:	RPS 2023	Job Ref:	NI 2545	
Statue	Einal	Date:	June 2024	1











Viewpoint Map

Camera	Nikon D600	Easting	719046	Title:
Date	02.04.23 11:55	Northing	733019	
View height	1.65 m AGL	Direction	75°	
riald agreem	ces	Distance	000	

VP09 Beach Road Proposed View

Data Details	Drawn by:	PM	Projec
Projection: IRENET	Checked:	RH	
Data Source: RPS 2023	Job Ref:	NI 2545	
Status Einal	Date:	June 2024	1











Viewpoint Map

Camera	Nikon D600	Easting	719331	Title:
Date	02.04.23 11:45	Northing	732472	
View height	1.65 m AGL	Direction	35°	
Field of View	65*	Distance	970 m	

VP10 Sandymount Strand Existing View

Data Details	Drawn by:	PM	Proje
Projection: IRENET	Checked:	RH	
Data Source: RPS 2023	Job Ref:	NI 2545	
Status: Final	Date:	June 2024	











Viewpoint Map

 Camera
 Nikon D600
 Easting
 7.19331
 Tit

 Date
 0.20.4.23 11.45
 Northing
 732472

 View height
 1.65 m AGL
 Direction
 35*

 Field of View
 65*
 Distance
 970 m

VP10 Sandymount Strand Red Line Extents

Data Details	Drawn by:	PM	Proje
Projection: IRENET	Checked:	RH	
Data Source: RPS 2023	Job Ref:	NI 2545	
Statue: Einal	Date:	June 2024	











Viewpoint Map

 Camera
 Nikon D600
 Easting
 719331
 TR

 Date
 0.2.04.23 11.45
 Northing
 732472

 View height
 1.65 m AGL
 Direction
 35°

 Field of View
 65°
 Distance
 970 m

vP10 Sandymount Strand Proposed View

Data Details	Drawn by:	PM	Proje
Projection: IRENET	Checked:	RH	
Data Source: RPS 2023	Job Ref:	NI 2545	
Status Einal	Date:	June 2024	











Viewpoint Map


Camera	Nikon D600	Easting	721347	Title:
Date	25.05.23 12:20	Northing	733845	
View height	1.65 m AGL	Direction	275*	
Field of Mour	cc+	Distance	EEO m	7

VP11 Great South Wall Existing View

Data Details	Drawn by:	PM	Project
Projection: IRENET	Checked:	RH	
Data Source: RPS 2023	Job Ref:	NI 2545	
Status: Final	Date:	June 2024	











Viewpoint Map


Camera	Nikon D600	Easting	721347	Title
Date	25.05.23 12:20	Northing	733845	7
View height	1.65 m AGL	Direction	275*	1
m. 11 640				7

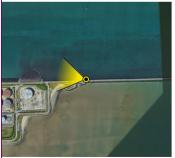
VP11 Great South Wall Red Line Extents

Data Details		rawn by:	PM	Proje
Projection: IRENET	C	hecked:	RH	
Data Source: RPS 20	123 Jo	b Ref:	NI 2545	
Statue: Einal	D	ate-	June 2024	











Viewpoint Map

Camera	Nikon D600	Easting	721347	Title:
Date	25.05.23 12:20	Northing	733845	
View height	1.65 m AGL	Direction	275*	1
mark to the state of				7

VP11 Great South Wall Proposed View

Data Details		Drawn by:	PM	Proje
Projection: IR	ENET	Checked:	RH	
Data Source:	RPS 2023	Job Ref:	NI 2545	
Statue	Einal	Date:	June 2024	1











Viewpoint Map

Camera	Nikon D600	Easting	722616	Titl
Date	02.04.23 10:50	Northing	729119	
View height	1.65 m AGL	Direction	335*	
m 11 610		Distance	4070	1

VP12 Blackrock Existing View

Data Details	Drawn by:	PM	Pro
Projection: IRENET	Checked:	RH	
Data Source: RPS 2023	Job Ref:	NI 2545	
Status: Final	Date:	June 2024	











Viewpoint Map

Camera	Nikon D600	Easting	722616	Title
Date	02.04.23 10:50	Northing	729119	
View height	1.65 m AGL	Direction	335*	
Field of View	65°	Distance	4675 m	1

VP12 Blackrock Red Line Extents

Data Details	Drawn by:	PM	Proje
Projection: IRENET	Checked:	RH	
Data Source: RPS 2023	Job Ref:	NI 2545	
Status: Final	Date:	June 2024	









Easting

Northing

Direction

Distance

02.04.23 10:50

1.65 m AGL

View height



Viewpoint Map

Title:

729119

4675 m

335°

VP12 Blackrock
Proposed View

Data Details	Drawn by:	PM	Pri
Projection: IRENET	Checked:	RH	
Data Source: RPS 2023	Job Ref:	NI 2545	
Status: Final	Date:	June 2024	











Viewpoint Map Tripod Location

Camera	Nikon D600	Easting	720287	Ti
Date	25.05.23 12:45	Northing	733677	
View height	1.65 m AGL	Direction	65*	
Field of View	65*	Distance	400 m	

e:	
١	/P13 Pigeon House Harbour
	Existing View

Data Details		Drawn by:	PM	Proje
	Projection: IRENET	Checked:	RH	
	Data Source: RPS 2023	Job Ref:	NI 2545	
	Status Final	Date	June 2024	











Viewpoint Map

Camera	Nikon D600	Easting	720287	Title:
Date	25.05.23 12:45	Northing	733677	VP13 Pigeon House
View height	1.65 m AGL	Direction	65°	Red Line Exte
Field of View	65*	Distance	400 m	

e:		
	VP13	Pigeon House Harbour
		Red Line Extents

Data Details		Drawn by:	PM	Proje
	Projection: IRENET	Checked:	RH	
	Data Source: RPS 20:	3 Job Ref:	NI 2545	
	Status Einal	Date:	June 2024	











Viewpoint Map Tripod Location

Camera	Nikon D600	Easting	720287	Titl
Date	25.05.23 12:45	Northing	733677	
View height	1.65 m AGL	Direction	65°	
Field of View	65*	Distance	400 m	

VP13 Pigeon House Harbour
Proposed View

Data Details	Drawn by:	PM	Project:
Projection: IRENET	Checked:	RH	
Data Source: RPS 2023	Job Ref:	NI 2545	
Status: Eigal	Date	Juno 2024	



