

Environmental Impact Assessment Report

Appendix 5.1

Volume 3 Part 2








APPENDIX 5-1
CGI RENDERS OF 3FM PROJECT


26/06/2024








CGI Aerial View of the Proposed 3FM Development, looking southeast



CGI Aerial View of Proposed SPAR River Liffey crossing and Tom Clarke Bridge in the foreground



CGI Aerial View of Proposed SPAR River Liffey crossing (lifting span closed) and Tom Clarke Bridge in the foreground, looking east



CGI Aerial View of Proposed SPAR River Liffey crossing (lifting span open) and Tom Clarke Bridge in the foreground, looking east



CGI View along the SPAR 5m active travel route, looking east




CGI View of Proposed Area N – Lo-Lo Terminal, looking southeast




CGI Water Level View of Proposed Area N – Lo-Lo Terminal, looking south



CGI Aerial Image of Proposed Area L – Lo-Lo Terminal, looking south



CGI Water Level View of Proposed Area L – Lo-Lo Terminal, looking southeast




CGI Aerial Image of Proposed Area K - Ro-Ro Terminal from riverside, looking southeast



CGI Aerial Image of Proposed Area K - Ro-Ro Terminal from riverside, looking south



CGI Aerial Image of Proposed Area K – Ro-Ro Terminal from landside, looking north



CGI Aerial Image of Proposed Area O – Ro-Ro Terminal, from Port Park looking east



CGI Aerial Overview Image of Proposed Maritime Village and interface with SPAR, looking north



CGI Water Level View of Proposed Maritime Village, Harbour Operations and fuel berth pontoons, looking south



CGI Comparison Renders: Tom Clarke Bridge Pigeon House Road Cambridge Road Entrance

Existing View at Tom Clarke Bridge, looking east



CGI Proposed View at Tom Clarke Bridge, looking east



Existing View at Pigeon House Road, looking east



CGI Proposed View at Pigeon House Road, looking east



Existing View at Pigeon House Road, along SPAR, looking north



CGI Proposed View at Pigeon House Road, along SPAR, looking north



Existing View at Cambridge Road Entrance, looking north



CGI Proposed View at Cambridge Road Entrance, looking north

