
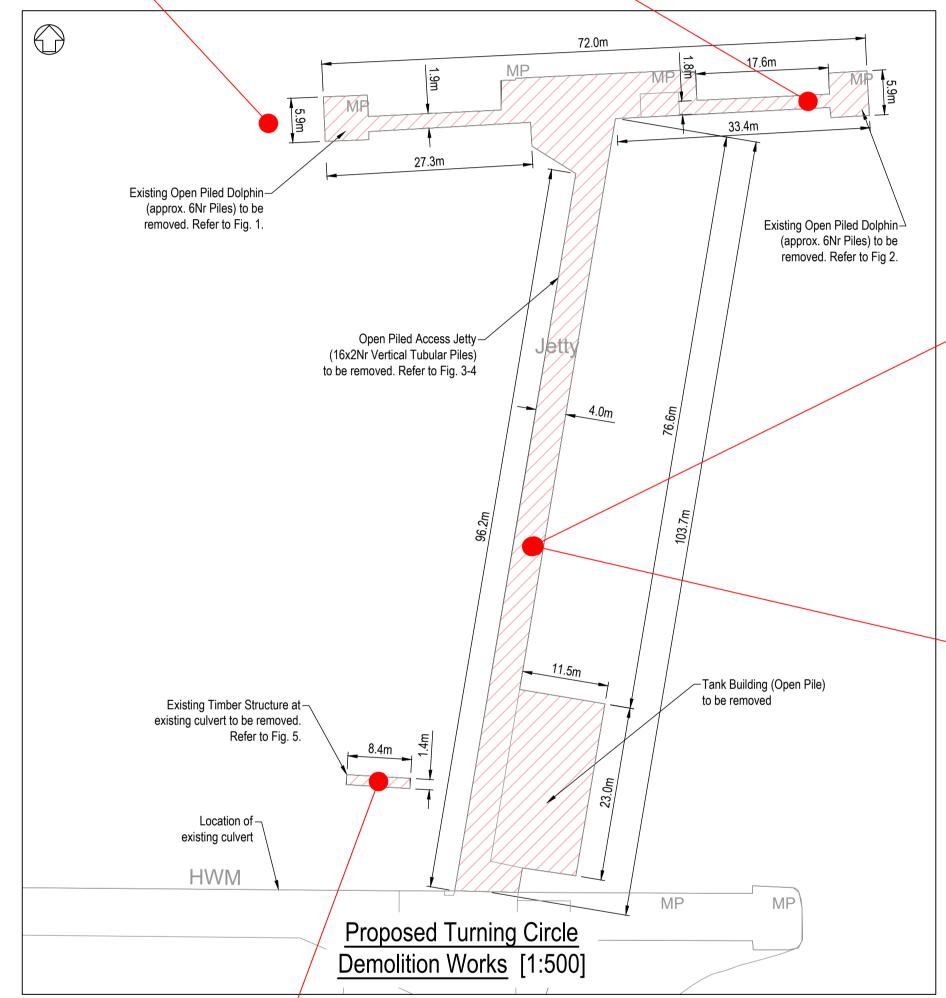


Existing Westward Dolphin and Gangway [Fig. 1]



Existing Eastward Dolphin and Gangway [Fig. 2]





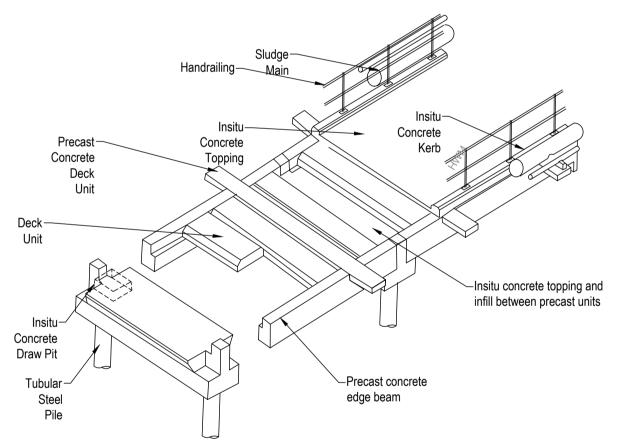
Existing Timber Structure at Culvert [Fig. 5]

NOTES

- Verifying Dimensions.
 Dimensions shall be verified against such other drawings or site conditions as pertain to this part of the work.
- Existing Services.
 Any information concerning the location of existing services indicated on this drawing is intended for general guidance only.
 - 3. Datum. Ordnance Datum Malin (unless noted otherwise)
 - CD refers to Chart Datum
 OD refers to Ordnance Datum Malin
 - 5. For section locations refer to CP1901-3FM-RPS-S45-05-DR-C-0501



Existing Access Jetty [Fig. 3]



Existing Access Jetty Construction Features [1:1000]

P01	Revised for Planning Issue				M.H.	28/06/2024
rev	amendments	5			check	date
	74 Be	nwood House Boucher Road Ifast 12 6RZ	T F W E	+44 (0 www.i) 28 90 66) 28 90 66 r psgroup. l@rpsgrou	8286 com/ireland
Clier	nt					
	ÁT	MHLACHT HA CLIATH BLIN PORT				
Proje	ect					
	3FM	Projec	t	Bringir Dublin To 2040	ig Port)	
Title	Obin Turni	n a Cinala				
	Ship Turni Proposed	ng Circle Demolition	Wo	orks		
Proj	ect Number	Sheet Size		Dra	Drawing Scale	
	IBM0842	A1			1:5	00
Drav	ving Number					
	CP1901-3	FM-RPS-	S45	5-05	-DR-C	C-0503
(
	vn By	Status		F	Revision	
	vn By J.R.	Status S4		F	Revision P()1
Drav	-	1	•		P(Date	0/2023

